13) Rocks are formed by minerals.

14) Granite, Basalt and Gabbro belong to the sedimentary rock type.



Agaram.LK - Keep your dreams alive!

Royal College - Colombo 07

රාජකීය වි**දහා**ලය- කොළඹ 07

Grade 11 - First Term Test –March 2021

Time: 1 hour

(T/F)

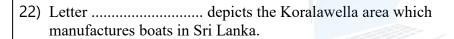
(T/F)

Geogra	phy .	. I
--------	-------	-----

	61 E 1
Nar	ne: Index no:
	This paper consists of 40 questions. Use a separate paper to write answers.
•	Select and write the correct answer for questions 1 – 10.
1)	The total ecological systems integrating plant and animal life which constantly interact is termed the
2)	is a gascous substance which is present in trace amounts in the atmosphere. (Helium / Carbon Dioxide / Nitrogen)
3)	is not a spontaneous resource among resources in the environment. (sunlight / air / irrigated water)
4)	The sea is not connected to the ocean. (Okhotsk / Carribean / Caspian)
5)	AT 307 / BG 450 are 2 varieties ofseeds found in laboratories. (maize / wheat / paddy)
6)	Mica graphite mines such as Thalagoda and Madumana in Sri Lanka are located indistrict. (Anuradhapura / Polonnaruwa / Matale)
7)	rocks were used for construction of stairways, guardstones in Anuradhapura and Mihintale etc. (Gneiss / Limestone / Basalt)
8)	The meteorologist is credited as the first to develop a "theory of plate tectonics" (Ptolemy / Arthur Holenes / Alfred Wegener)
9)	Although Sri Lanka is a small island, it is fed by river valleys. (203 / 103 / 63)
10)	is a large ground water basin in Sri Lanka. (Mulankawil / Anawilundawa / Madunagala)
•	f the following statements are true write 'T' and if it is incorrect write "F" for the questions 11 – 15.
11)	The physical characteristics of the earth are considered to be topography and climate. (T/F)
12)	The export earnings are 24% (2012) and employment is 31% in the agricultural sector in Sri Lanka. (T/F)



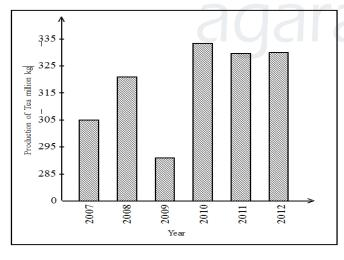
- 15) Around 76% of the total world population lives in the two continents of Asia and Europe. (T/F)
- Write short answers for the following questions from 16 25.
- 16) monsoon rains are active in Sri Lanka from May to September.
- 17) There are 20 national parks and about sanctuaries in Sri Lanka.
- 18) Research institute at Kananwila is engaged in activities such as
- 19) By the year...., the world population had grown to one billion.
- 20) There are around countries which have a population of over a 100 million.
- Use the following Sri Lankan map to write answers for the questions 21 and 22.
- 21) Which letter depicts the district in which the Senanayaka Samudraya, one of the main reservoirs of Sri Lanka, is located......



Agaram.LK - Keep your dreams alive!

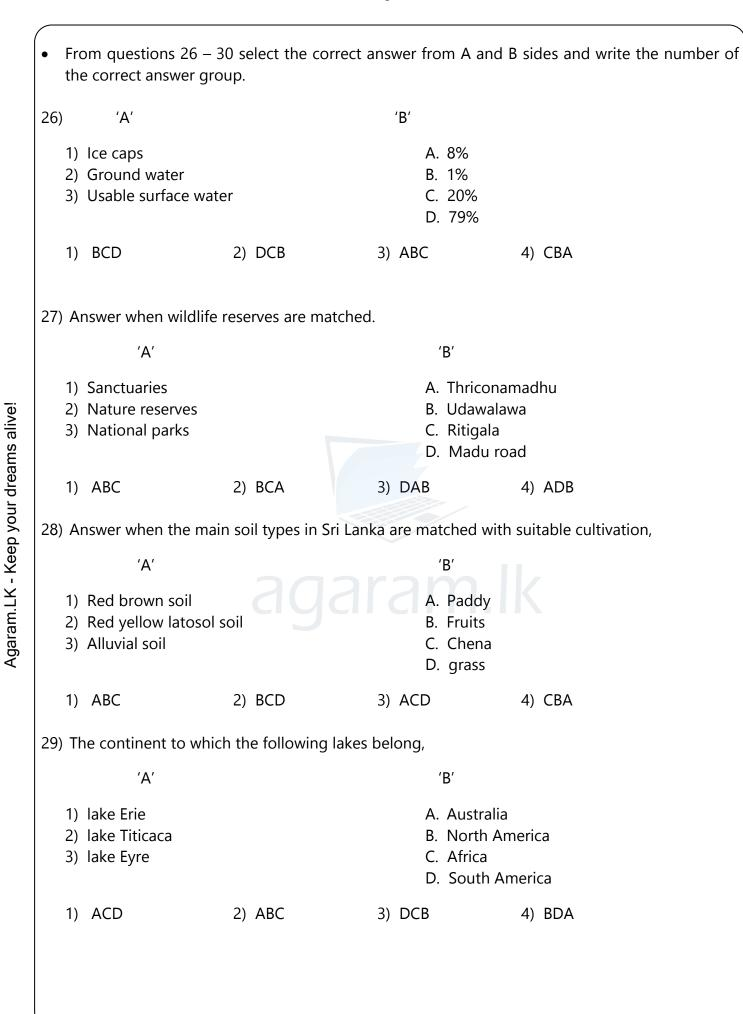


 Use the following graph which shows the quantity of Tea production in Sri Lanka, to write answers for the questions 23 – 25.



- 23) What is the highest value of Tea production in Sri Lanka?
- 24) What were the years that had similar amount of productions?.....
- 25) What was the year in which tea production declined?







							$\overline{}$
30)	The export villages est	tablished for each cro	ops.				
	'A'			'B'			
	 Betel Chillies Cashew 			A. Rajangan B. Dambade C. Katugam D. Bata - At	eniya pola		
	1) BCD	2) DCB	3)	ABC	4) CAB		
•	Write the number whic	ch belongs to the co	rrec	t answer.			
31)	Which sector is currer	ntly the most influent	ial	sector providing o	capital in setting up i	ndust	tries in
	the world.1) voluntary organiza3) Multinational corp		-	private sector state sector		()
32)	32) Select the correct answer for the 3 countries which are engaged in commercial dairy farming in						
the Southern Hemisphere. 1) India, Newzealand, Denmark 3) India, China, Argentina			2) Australia, Newzealand, Argentina4) Denmark, Argentina, Australia)	
33)	The least populous dis 1) Jaffna	strict in Sri Lanka is, 2) Mannar	3)	Vavunia	4) Mulativu	()
34) The following factor depends on natural growth and migration,							
·			2) population growth4) population distribution)	
35)	It is not a main city wl 1) Nairobi	nich belongs to the A 2) Lagos		an continent. Cairo	4) Buenos Aires	()
36)	Vertical and horizonta 1) red	al lines of the grid sys 2) blue		n in metric maps black	are drawn in. 4) brown	()
37)	The place that has b	peen selected as the	e ba	ase point to pre	pare the metric grid	d syst	em in
compiling the Sri Lankan matric map. 1) Peak of Namunukula 3) Peak of Piduruthalagala			2) Peak of S 4) Peak of T	amanala	()	
38)	The actual land area of 1) 50 km ²	overed by a map she 2) 80 km²	eet (of 1:50,000 metric 3) 500 km²	-	()

Agaram.LK - Keep your dreams alive!



39)	What is the value of 60 1) 180^0) minutes in degrees 2) 60 ⁰		30 ⁰	4) 1 ⁰	()	
40) In the upper margin of the outer border, letter B shows,								
	1) Type of map		2)	scale				
	3) Number of the map		4)	Name of the map	p	()	
					40 m	arks		



Agaram.LK - Keep your dreams alive!

